Scottsdale
City Government
Overview






























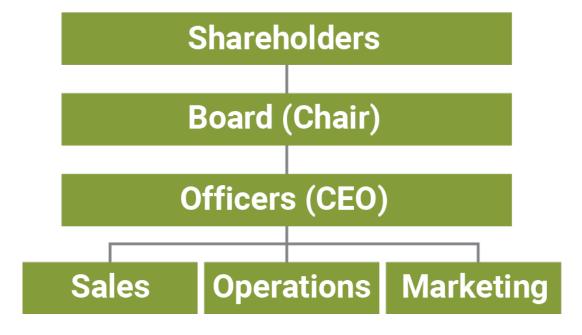




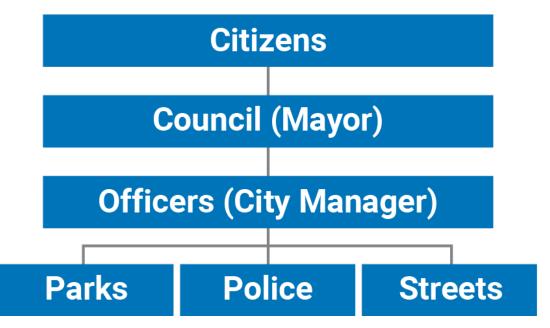
"The municipal government provided by this charter shall be known as the council manager form of government."



Corporate Model



Council-Manager Form of Government





Key thoughts from the ICMA Code of Ethics...

professional management
essential to effective, efficient,
equitable and democratic
local government

highest ideals of honor and integrity in all relationships to merit respect and confidence serve the best interests of all community members







Mayor and City Council



Mayor Lisa Borowsky



Jan Dubauskas



Barry Graham



Adam Kwasman



Kathy Littlefield



Maryann McAllen



Solange Whitehead



Charter Officers



Sherry Scott City Attorney



Lai Cluff Acting City Auditor



Ben Lane City Clerk



Greg Caton Interim City Manager



Sonia Andrews City Treasurer / CFO

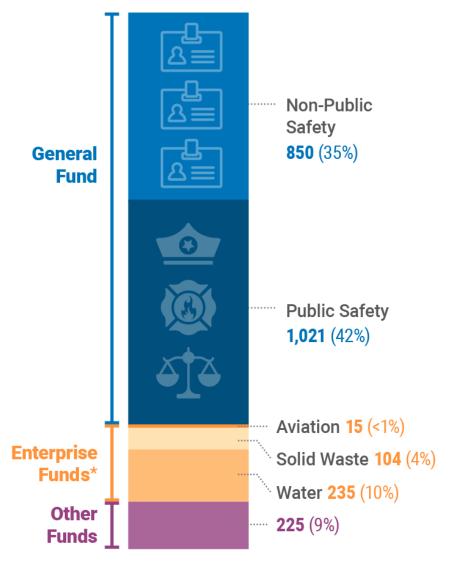


Marianne Bayardi Presiding Judge



Nearly half of all 2,450 full-time city employees work in Public Safety

(City Court, Fire and Police)



*An Enterprise Fund operates similarly to a private business. Instead of taxes, revenues are generated from user fees or charges which cover all operating and capital expenses



Federal Government

State Government

City of Scottsdale

Maricopa County

School Districts

Other Special Districts and Governments






Scottsdale Sister Cities

Go to ScottsdaleAZ.gov, search "Sister Cities"





The City Charter

- Defines the city's powers and functions.
- Sets the governance structure including seven elected officials:
- Mayor and six Councilmembers and six city officers:
- City Attorney, City Auditor, City Clerk, City Judge, City Manager, City Treasurer/CFO
- Amending or modifying the charter requires a public vote.

Go to ScottsdaleAZ.gov, search "Charter"



Sec. 2-7. Reserved.

Editor's note—Ord. No. 3249, § 1, adopted Aug. 16, 1999, repealed §§ 2-7, 2-8 in their entirety. Formerly, said sections pertained to qualified elector definition and petition circulators. See the Code Comparative Table.

Secs. 2-8-2-15. Reserved.

ARTICLE II. CITY COUNCIL

DIVISION 1. GENERALLY

Sec. 2-16. Mayor.

The mayor shall sign all orders, together with warrants, drawn on the treasury. He shall execute all bonds, deeds, leases, conveyances, and all other instruments authorized by the council and requiring his signature. In addition to the requirements of this section, he shall perform such other duties as may be required of him by law. (Code 1972, § 2-301)

Charter references—Mayor generally, art. 2, §§ 3, 6, 7; mayor authorized to sign contracts, art. 8, § 1.

Sec. 2-17. Date and time of regular meetings.

The council holds regular meetings at 5:00 p.m. on the first and third Tuesday of each month. The mayor or four (4) members of the council may schedule additional regular meetings, or may cancel or reschedule any regularly scheduled meeting to any day or time of the same month, but not less than two (2) regular meetings shall be held each month. At the discretion of the mayor or four (4) members of the council, regular meetings that are scheduled to be conducted on consecutive days may be combined and held on either of the two (2) days, and shall be considered a single meeting.

Special meetings of the council may be scheduled by the city clerk at either the request of the mayor or four (4) members of the council.

A notice of regular meeting changes or scheduled special meetings shall be posted as required by law.

(Code 1972, § 2-201; Ord. No. 2270, § 1, 11-6-89; Ord. No. 2499, § 1, 11-2-92; Ord. No. 3660, § 1, 12-13-05; Ord. No. 3967, § 1, 9-20-11)

Charter reference—Council meetings generally, art. 2, § 12 et seq.

Sec 2-18. Rules of Council Procedure.

Unless otherwise provided by law, the council, by majority vote, shall adopt a resolution setting forth Rules of Council Procedure. The process for amending these Rules shall also be by resolution. (Code 1972, § 2-201; Ord. No. 3967, § 2, 9-20-11)

Charter reference—Public meetings required, art. 2, § 12.

State law reference—When closed meetings authorized, A.R.S. § 38-431.02.

Secs. 2-19—2-23. Reserved.

Editor's note—Ord. No. 3967, § 3, adopted September 20, 2011, repealed §§ 2-19—2-23, which pertained to agenda; introduction and sponsorship of ordinances, resolutions, etc. review of ordinances, resolutions, etc., by city attorney and city manager; voting; and committees. See also the Code Comparative Table.

Secs. 2-24—2-35. Reserved.

DIVISION 2. RESERVED*

Secs. 2-36—2-46. Reserved.

DIVISION 3. CODE OF ETHICAL BEHAVIOR: GENERAL

Sec. 2-47. Definitions.

The following words, terms and phrases, when used in divisions 3 and 4 of this article of the Code shall have the meanings ascribed to them in this section, except where the context clearly indicates a different meaning:

City official means the mayor, members of the city council, and individuals appointed to serve on the city's boards, commissions, committees, task forces, and other appointed advisory groups.

City of Scottsdale Code of Ethical Behavior means the provisions set forth in divisions 3 and 4 of this article.

 $\it Ethics\ code$ means the City of Scottsdale Code of Ethical Behavior.

(Ord. No. 3675, § 1, 5-2-06)

City Code

- Collection of ordinances adopted by the City Council
- 27 Chapters and two Appendices the Zoning Ordinance and the Tax Code
- Referred to as Scottsdale Revised Code or City Code
- Does not include Resolutions, which are statements of policy or direction

Go to ScottsdaleAZ.gov, search "City Code"




^{*}Ord. No. 3967, § 3, adopted September 20, 2011, repealed Div. 2, §§ 2-36—2-244, which pertained to rules of order. See also the Code Comparative Table.

CIRCLE MOUNTAIN RE HONDA BOW RD ROCKAWAY HILLS RD DESERT HILLS DR. Corefree JOY RANCH RD. STAGECOACH PASS CAREFREE HWY. DOVE VALLEY RD LONE MOUNTAIN RO Maricopa County DOILETA DE. DYNAMITE BLVD JOMAX RD. Regional Use Overlay HAPPY VALLEY RO PRINACLE PEAK RD DEER VALLEY RD. LOOP 101 DESCRIPTION OF THE PARTY OF THE BELL RD./TRANK LLOYD WRIGHT BLVD. GREENWAY PKWS tul suncotton on CACTUS RD. SHEA BOYD. DOUBLETREE RANCH RD MCCORNICE PKWY UNCOUNDS. uture Land Use MIDDINALD DR Rural Neighborhoods CHAPARRAL ROJCAMELEACK RD Suburban Neighborhoods ployment: Light Industrial/Office CAMELBACK RD. Urban Neighborhoods NOIAN SCHOOL RD Mixed-Use Neighborhoods ultural/Institutional or Public Use THOMAS RD. Resorts/Tourism //// Regional Use Overlay McDOWELL RO latural Open Space LOOP 200 Shea Corridor Overlay McDowell Sonoran Preserve MODBLES RD Mayo Support District Overlay ---- City Boundary Line befor to 54-2N-1989 at al., DC Ranchill scottsdale McDowell Sanaran Preserve Recommended Study Boundary (RSB) See Open Space Element) Bushale the general location and distribution undaries are advisory and use the close of the various categories of land uses anticipated miparable Scottsdale land use categories

The General Plan

More than just a map, the General Plan is a voter-approved statement of goals and policies that work as the primary tool for guiding the future development of the city. Go to ScottsdaleAZ.gov, search "General Plan"







Respect Character and Culture



Conserve and Preserve the Environment



Collaborate and Engage



Foster Well-Being



Connect the Community



Revitalize Responsibly





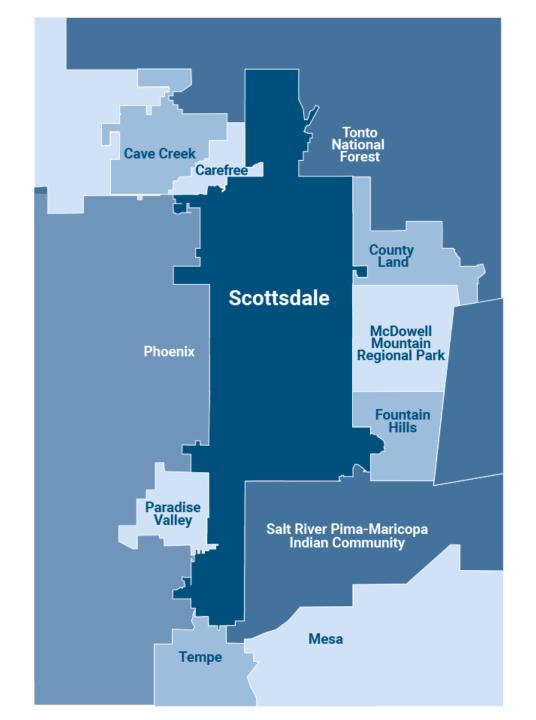


Advance Innovation and Prosperity



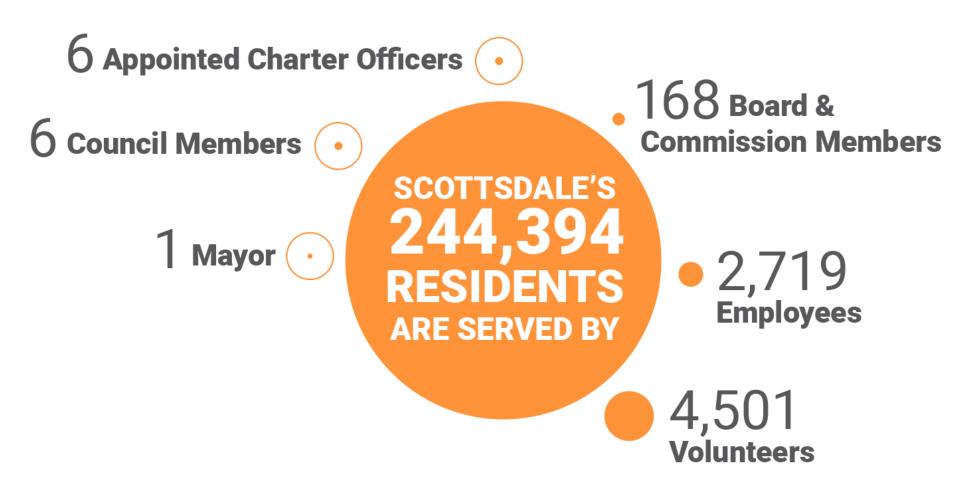
Who are Scottsdale's neighbors?

Scottsdale is bordered by 1 tribal community, 5 municipalities, Maricopa County & the Tonto National Forest





Nearly 7,000 people directly serve the residents of Scottsdale



Source: U.S. Census Quickfacts (2023) and City of Scottsdale



Citizen Advisory Groups

The Citizen Advisory Groups advise the City Council on a wide variety of policy matters.

To learn more or volunteer, go to ScottsdaleAZ.gov and search "Boards"

Commissions

Airport
Environment
Historic Preservation
Human Relations
Human Services
McDowell Sonoran Preserve

Neighborhood

Parks and Recreation

Planning

Tourism Development

Veterans

Budget Review

Boards

Adjustment
Building Appeals
Development Review
Judicial Appointments
Library
Loss Trust Fund

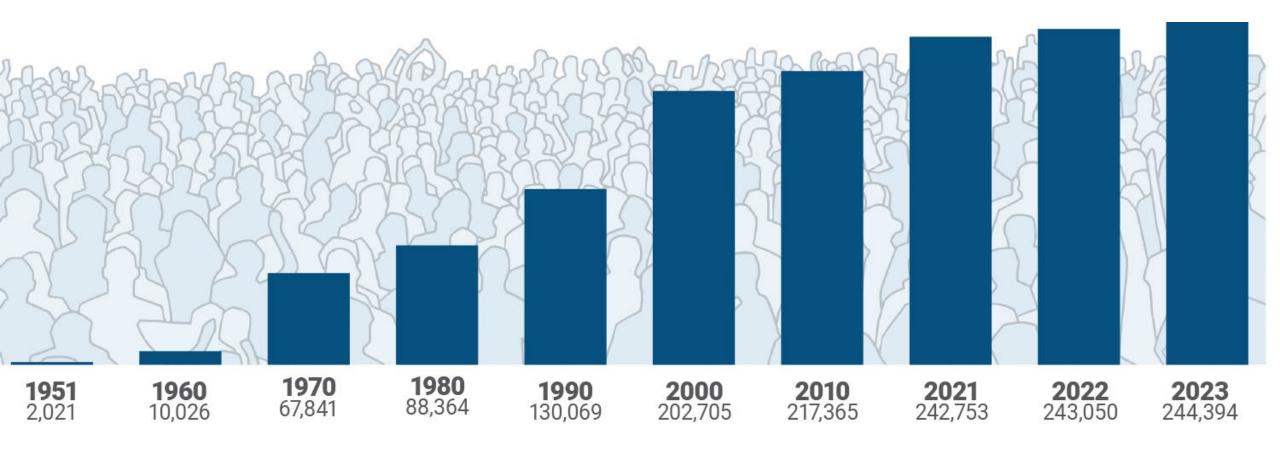
Personnel

Public Safety Personnel Retirement – Fire Local

Public Safety Personnel Retirement – Police Local



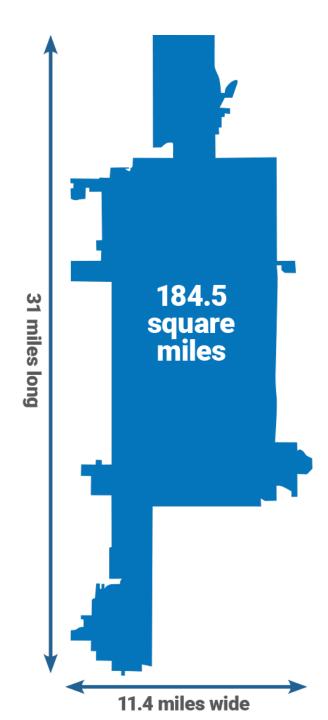
Scottsdale is the 93rd largest city in the U.S. by population, and has nearly a quarter million residents.



Source: U.S. Census

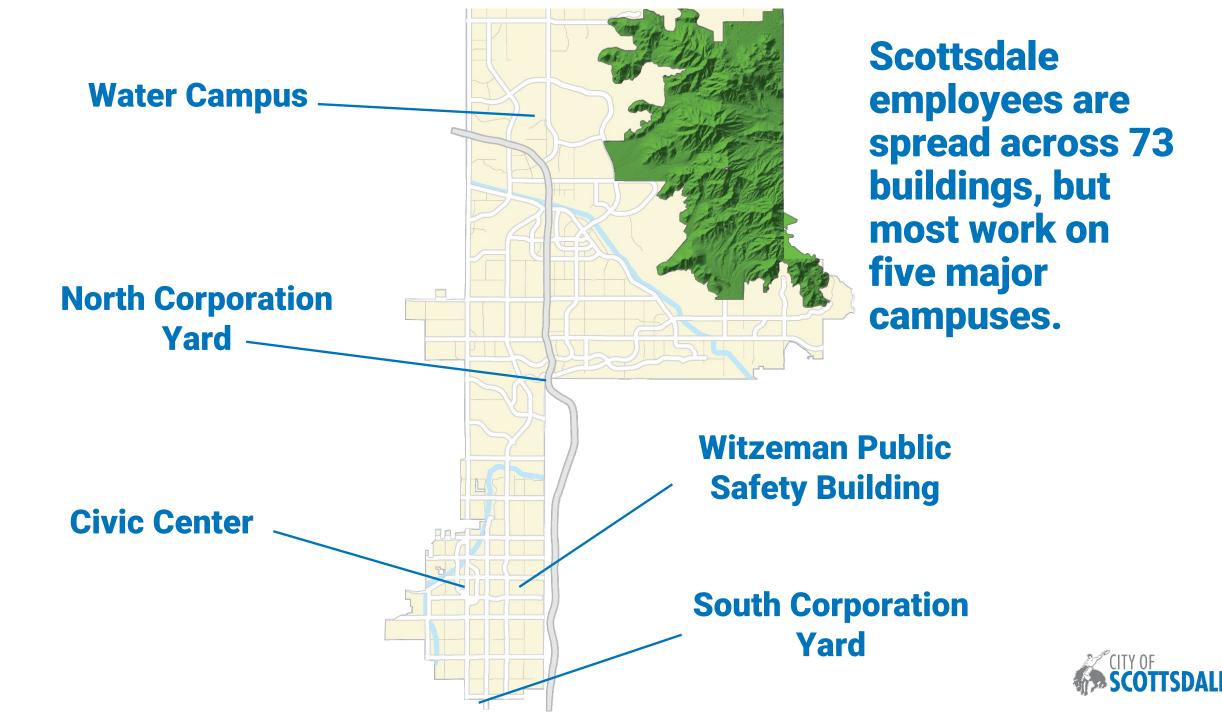


Scottsdale is the 48th largest city in the U.S. by area.



Source: U.S. Census (2020-2021) and City of Scottsdale





More than one-third of Scottsdale's land area is open space.





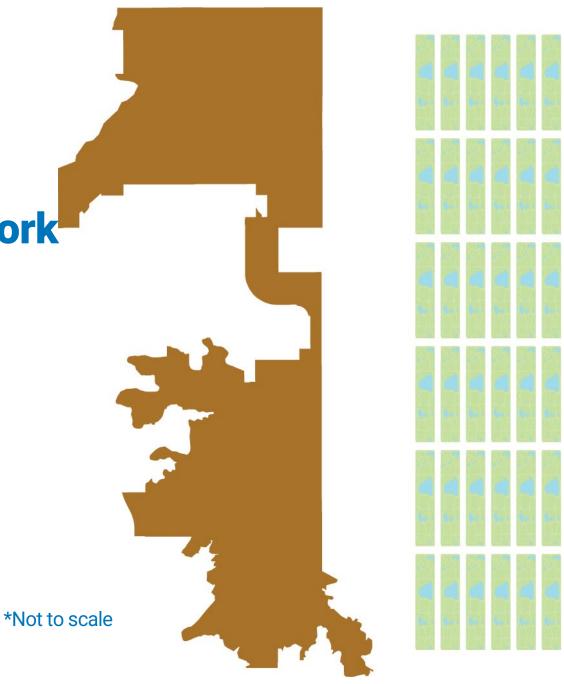
3% Mixed Use

9% Non-Residential

Source: City of Scottsdale Long-Range Planning

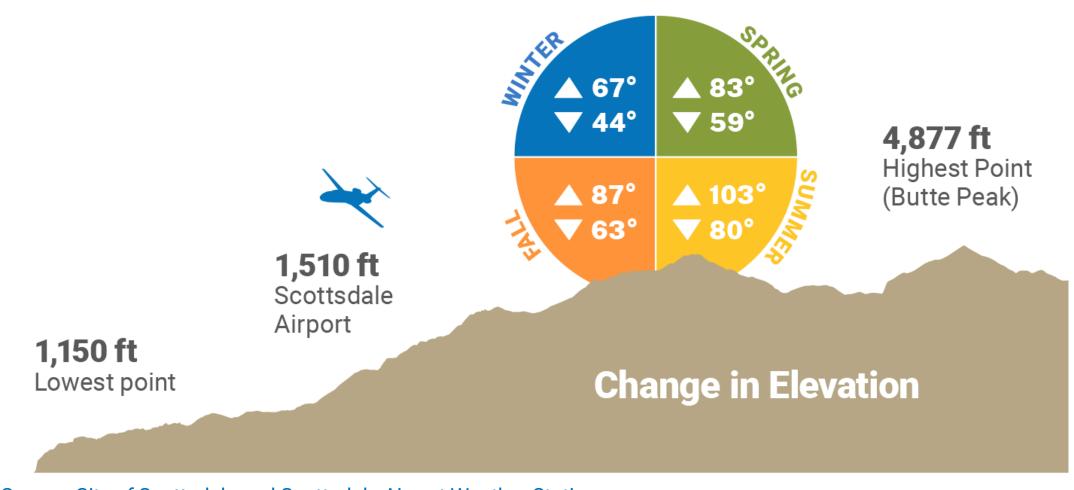


The 48 square miles of Scottsdale's McDowell Sonoran Preserve is the equivalent to 36 of New York City's Central Park





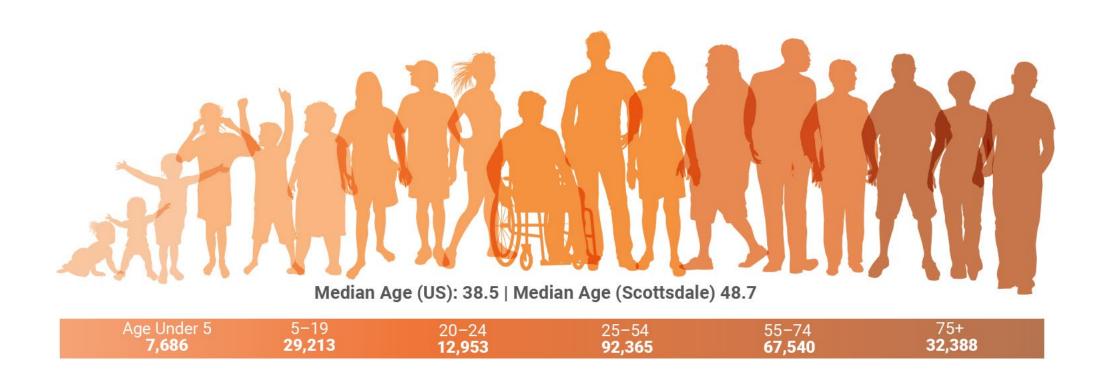
Scottsdale's elevation rises by nearly 4,000 feet from south to north.





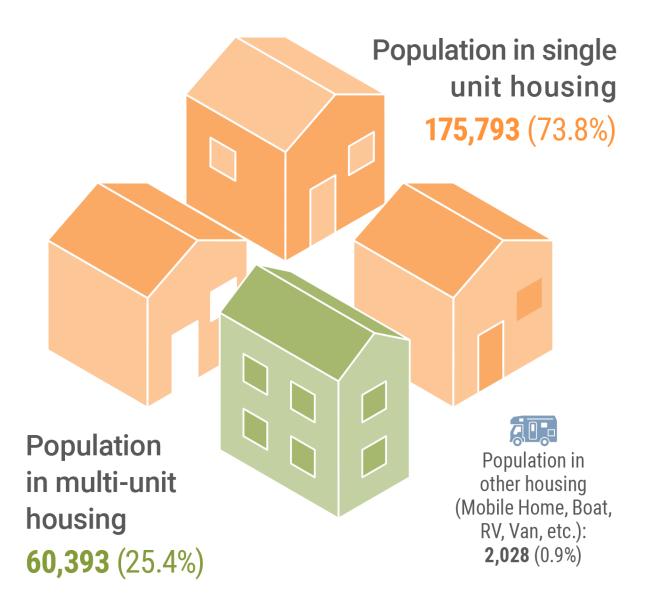


Scottsdale's median age of 48.7 is 10 years older than the U.S. median age of 38.5.





Almost 3 in 4 Scottsdale residents live in single unit housing.





Most housing units in Scottsdale are owner occupied.



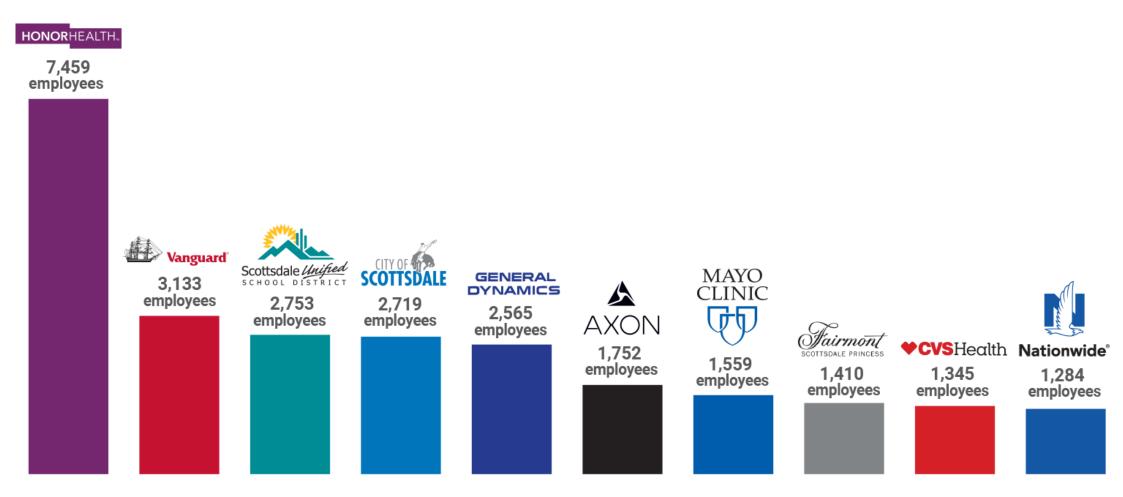


136,665 total housing units




Health care and finance firms lead the list of top employers.*

* Excludes grocers, convenience stores and traditional retail stores.





More people come to work in Scottsdale each day than leave to work in other communities.



Scottsdale businesses and organizations have nearly

200,000

employees



3

1 in 5 tax dollars (about \$74 million) were generated by the 10.8 m visitors to Scottsdale











1. Pinnacle Peak Park

Preserve Gateway and Scottsdale's
 McDowell Sonoran Preserve

3. TPC Scottsdale

4. WestWorld

5. Scottsdale Airport/Airpark







7. McCormick-Stillman Railroad Park



8. Indian Bend Wash Greenbelt



9. Scottsdale Fashion Square



10. Scottsdale Waterfront



11. Civic Center



12. Scottsdale's Museum of the West




13. Scottsdale Stadium













SOLUTION IN THE U.S. !!











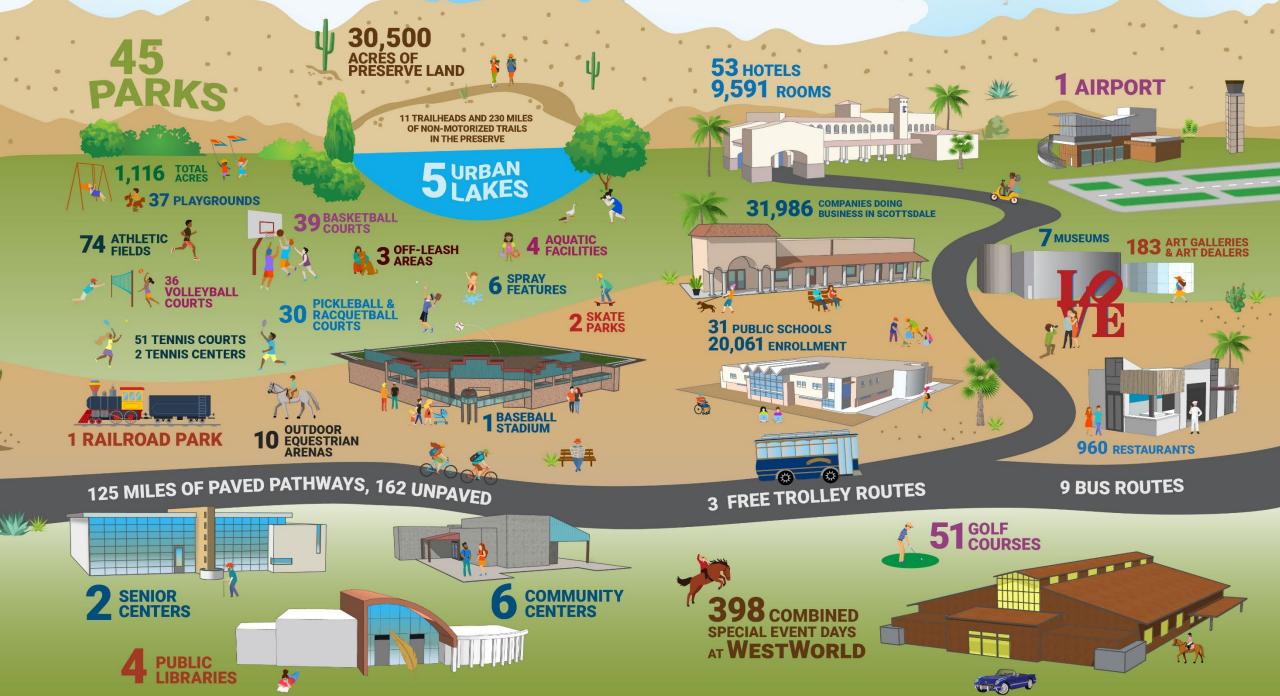




Simply Better Service for a World-Class Community









Connect with us to get and give important information that matters to you.





Subscribe to Scottsdale Update - weekly e-news ScottsdaleAZ.gov, search "news"



facebook.com/ScottsdaleAZgov



@ScottsdaleAZgov



@ScottsdaleAZgov



youtube.com/user/ScottsdaleAZgov



Scan to view the complete list of social media acounts.



SCOTTSDALE **EZ**

Whether it's a broken streetlight, a fresh pothole or a missing trash can, our EZ online service makes it easier for residents to report problems with city facilities or services.

ScottsdaleAZ.gov, search "EZ"



Find real-time information about construction activity, development requests, building permits, code enforcement notices and crime activity. Simply enter your address or intersection and view all activity in the last six months.

ScottsdaleAZ.gov, search "My Neighborhood"



The city of Scottsdale partners with Nextdoor, the private social network for neighborhoods, to improve citywide and neighbor-to-neighbor communications. Register at Nextdoor.com



Find a variety of city e-newsletters at ScottsdaleAZ.gov, search "email subscriptions"

